Exploring the Risks and Impacts of Climate Change on Australia: Sectoral impacts Land, Water and Nature Australian Climate Roundtable 19 March 2020





### **Topics**

Time	Торіс
09:00 am	Start
09:05 am	Welcome, Overview and Purpose
09:15 am	Climate change impact: Australia's water resources and dependent systems: Dr Chantal Donnelly, Leader, Water Investigations team, Bureau of Meteorology
09:35 am	Questions re: Presentation 1
10:00 am	Climate change impact: Australia's agricultural and natural systems: Professor Lesley Hughes, Department of Biological Sciences, Macquarie University
10:20 am	Questions re: Presentation 2
10:40 am	BREAK – mute if you keep Skype running
11:00 am	Facilitated discussion: Implications for the Australian Climate Roundtable
12:00 pm	Close
Aigroup	aigroup.com.au

### **Overview and Purpose**



## Climate Change impacts on Water in Australia

Chantal Donnelly, Bureau of Meteorology, March 2020 with thanks to Francis Chiew, CSIRO.



Australian Government Bureau of Meteorology

Contact: Chantal Donnelly Chantal.donnelly@bom.gov.au

### **Talk Outline**

- 1. Why is Water Important?
- 2. Australian hydroclimate and water resources characteristics
- 3. Across the water balance: What have we observed and what is projected ?
  - Rainfall, soil moisture, streamflow, flooding, flash flooding, groundwater
- 4. What might that mean for water impacted activities?





### What's so important about water?


 Supports life! • Extinguishes fires Supports industries Supports ecosystems Supports recreation, tourism Supports resources extraction Supports energy systems – cooling water • Supports agriculture – dryland and irrigated Supports people – urban and rural drinking water supply





#### **Driest inhabited continent**

Water Availability Annual streamflow per km<sup>2</sup>



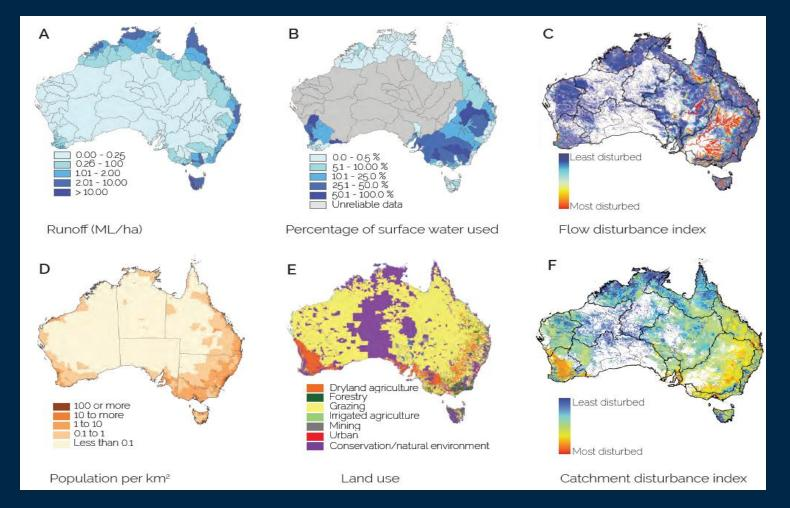
### Higher per capita water use

Water Use Daily consumption per capita





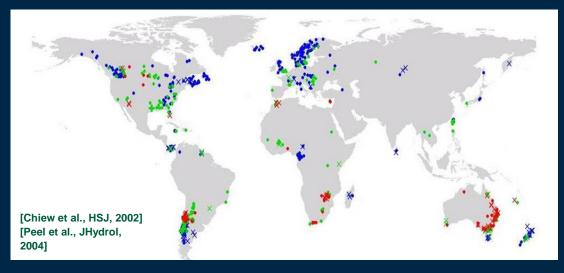
Rod Marsh for the Ian Potter Foundation and The Myer Foundation 2019 Sources: FAQ Aquastat and Chiew et al. (2006, 2007) Australian Hydroclimate





Sources: BoM, CSIRO, ABARES, Australian Rivers Institute





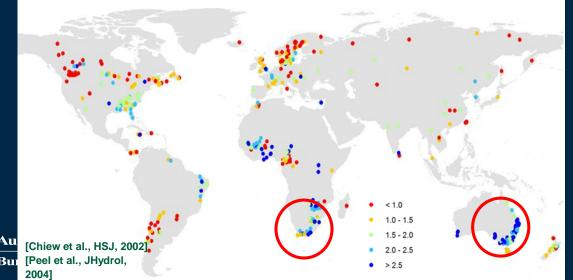
## How different are our river flows from year to year?

#### Inter-annual variability

- low variability
- medium variability
- high variability

#### **ENSO-streamflow teleconnection**

- little teleconnection
- x strong teleconnection

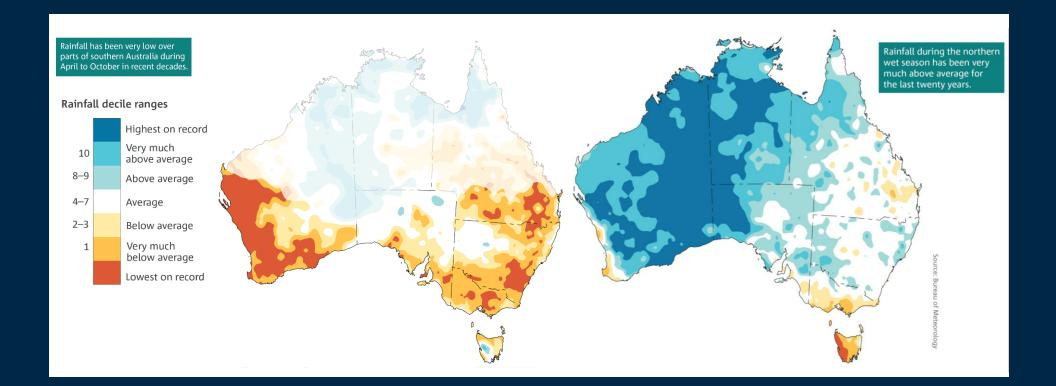


How is a change in rainfall reflected as a change in streamflow?

Rainfall elasticity of streamflow


•	< 1.0	
•	1.0 - 1.5	
•	1.5 - 2.0	
•	2.0 - 2.5	
•	> 2.5	

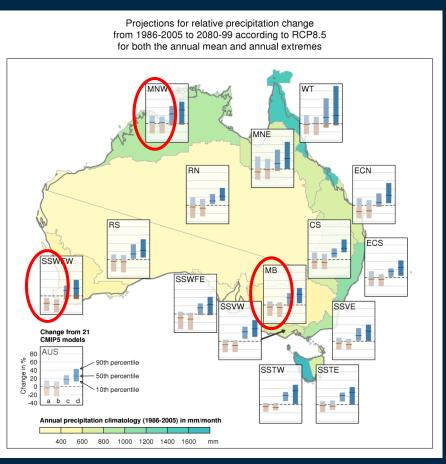




• Also, some evidence rainfall extremes are increasing

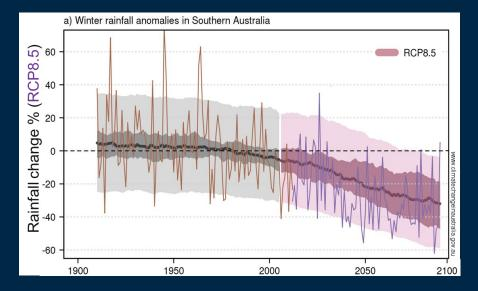




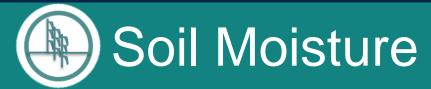


Australian Government Bureau of Meteorology

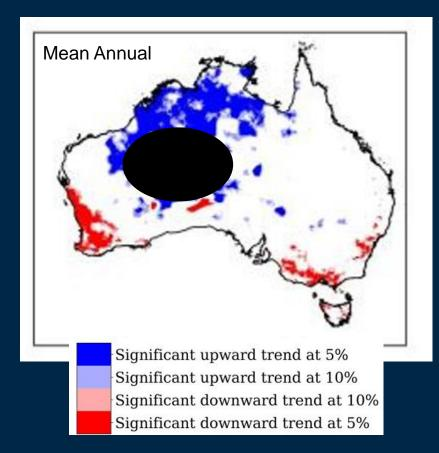
- Large range of changes to northern Australian rainfall – how will monsoon change?
- Drying tend projected to continue in southwest WA, southeastern Australia
- Winter rainfall declines also to continue in Southern Australia



From CSIRO and BOM, Climate Change in Australia, 2015



#### **Observed Trends**



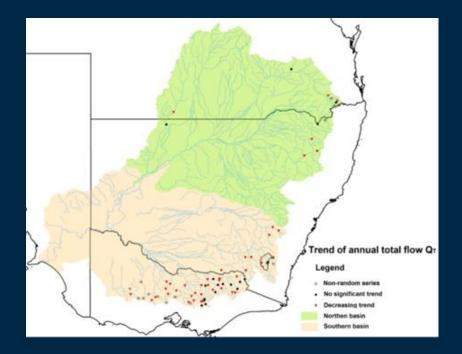
- Similar trends to rainfall
- But higher evaporation and plant evapotranspiration also contributes to drying.
- This is driven by hotter temperatures, but observed wind decreases may counteract - some uncertainty about how this will change in future.



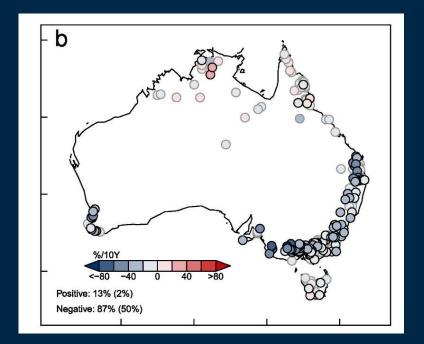


#### **Observed Trends**

- Mean streamflow is decreasing in many parts of the MDB
- Streamflow event sizes are decreasing in magnitude across most of Eastern Australia
- Drier catchment soils when it rains are decreasing the size of these inflow events



Trends in mean average streamflow in the MDB



Trends in 'peak flows' (events occurring on average 5 times/ year) (Wasko et al. 2019)



From Wasko, C., Nathan, R. Journal of Hydrology, 2019.

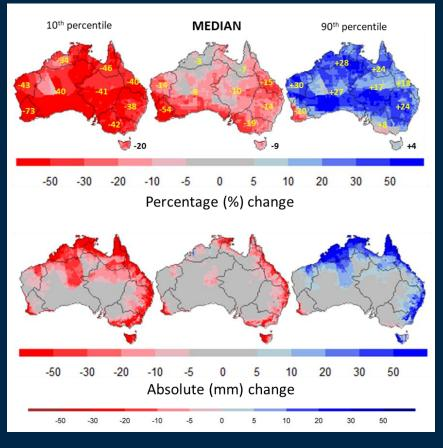


#### **Projected Changes**

#### Projections

- Nationally large range of possible futures!
- High confidence that runoff
   decreases in SW-WA, Tasmania
- High confidence in Winter runoff decreases (as seen for rainfall)
- Trends in runoff, generally similar to rainfall but amplified
- The MDB will be drier by 2030

#### Projections from 42 CMIP5 (IPCC AR5) GCMs, 1 HM



Percentage change in future mean RUNOFF (RCP8.5, 2046–2075)



Future runoff projections for Australia | Francis Chiew, CSIRO



#### **Projected Changes**

#### Projections from 42 CMIP5 (IPCC AR5) GCMs, 1 HM

#### 10<sup>th</sup> percentile MEDIAN 90<sup>th</sup> percentile Water availability assessment 20 30 50 -10 10 Reduced water availabilit Percentage (%) change 1234 Regional water availability reduction (GL/y) based of assessment locations -10 10 20 30 50 -5 0 Absolute (mm) change 20 30 50 Projected streamflow 2030s e change in future mean RUNOFF (CSIRO 2010) (RCP8.5, 2046-2075)

#### Projections

- Nationally large range of possible futures!
- High confidence that runoff decreases in SW-WA, Tasma
- High confidence in Winter rul decreases (as seen for rainfa
- Trends in runoff, generally si rainfall but amplified
- The MDB will be drier by 203

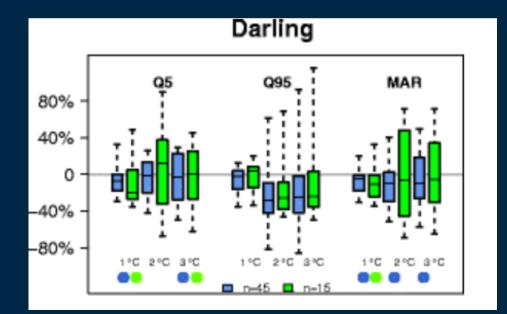
Australian Government Bureau of Meteorology

Future runoff projections for Australia | Francis Chiew, CSIRO



#### **Projected Changes**

How does the level of global warming impact on streamflow changes?



Gosling et al. 2017. Climatic Change

Australian Government Bureau of Meteorology

- Average flows (MAR) decreasing at 1 C and 2 C, uncertainty gets larger, the higher the warming
- High flows (Q5) no clear signal
- Low flows (Q95) decreasing, more at 2 C and 3 C than at 1 C





 While mean rainfall will decrease (a), extreme rainfall (c & d) will increase (high confidence)

Extreme rainfall is a predictor for flash flooding

(a)

(b)

(c) (d) all 42 GCMs

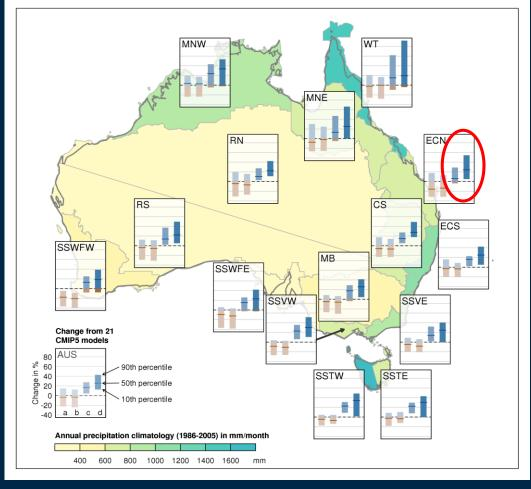
subset of 21 GCMs

wettest-day-in-year

1-in-20-year rainfall

• More work required on climate change impacts on flooding in Australia!

Projections for relative precipitation change from 1986-2005 to 2080-99 according to RCP8.5 for both the annual mean and annual extremes



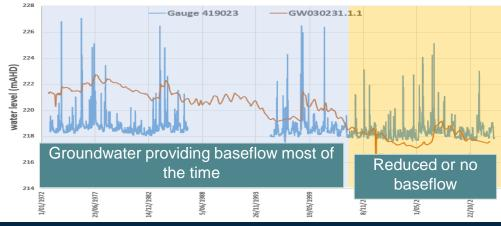


From CSIRO and BOM, Climate Change in Australia, 2015



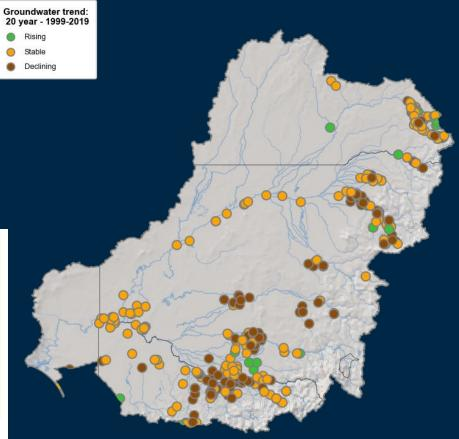
**Observed Trends** 

- Groundwater levels in MDB have decreased over the past 20 years
- Consistent with the decrease in Winter rainfall in the southern basin
- Post millennium drought connectivity to Groundwater lost in some areas



Variations in river level and groundwater over time





### Some Key Messages

- Soil moisture is currently decreasing in southwest and southeast of Australia.
- Mean rainfall and runoff is currently decreasing and somewhat likely to continue decreasing in southwest and southeast of Australia.
- *But*, annual variability is large (can mask or enhance climate change impacts in the short-term). Variability may increase.
- Winter rainfall and runoff is projected to decrease in major agricultural regions (*high confidence, SE Australia*).
- As a result Winter runoff and streamflow likely to decrease.
- For nearly all regions, flash flood risks will increase.
- Groundwater in the MDB is decreasing and might be expected to decrease going forward.





Photo credit: MDBA

### Some broader impacts/trends that we see


- Water Market value of water as a commodity is increasing.
- Water entitlements are shifting to higher value crops.
- Dryland agriculture in some regions will need to adapt to changing rainfall and soil moisture timing and amount.
- Increased investments into resilient drinking water sources will be needed.
- Possibly investments into resilient water production in other sectors.
- Cost of adaptation could be relatively high conflicting needs of drought and flood adaptation.
- Some environmental assets may not survive.



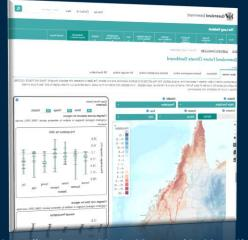


Photo credit: MDBA

#### How can I explore where this affects me and my business?



www.bom.gov.au/state-of-the-climate



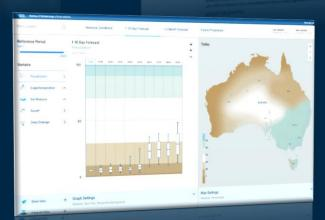
https://app.longpaddock.qld.gov.au/dashboard/



https://climatechange.environment.nsw.gov.au/Climateprojections-for-NSW/Interactive-map



www.climatechangeinaustralia.gov.au



www.bom.gov.au/water/landscape Future Climate projections available late 2020



Australian Government Bureau of Meteorology

Similar portals available in other states

### Thanks for your attention

Chantal Donnelly Head of Water Investigations team Chantal.donnelly@bom.gov.au 07 3239 8767



Australian Government Bureau of Meteorology www.bom.gov.au/water/landscape www.csiro.au/state-of-the-climate www.bom.gov.au/state-of-the-climate www.climatechangeinaustralia.gov.au

### Climate Change Impacts on Natural Systems

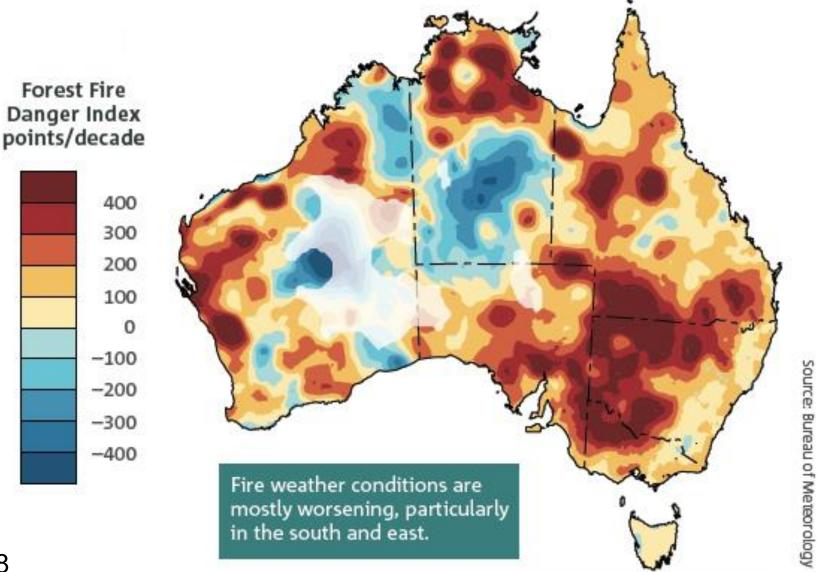
### Lesley Hughes





## **Observed trends in Forest Fire Danger Index** (1978 – 2017)

**CSIRO & BoM 2018** 



# Fires penetrating into new ecosystems

Were

Cente

Conserval



## 12 million hectares burnt

- >1.25 billion vertebrates killed (mammals, birds & reptiles)
- Many threatened species have lost most or all of their habitat





# 80% Blue Mountains World Heritage Area burnt

## 50% Gondawan rainforests burnt

## But wait...there's more

## **Coral reefs are bleaching**

Bleaching in 2016/17 &
 2017/18 → up to 50% loss
 coral cover on GBR

GBR worth ~\$6 billion p.a.
Provides 60,000-70,000 jobs

# Mangroves dying

# River red gums affected by drought & salinity

### **Massive fish mortality in Menindee Lakes**

# Saltwater intruding into freshwater ecosystems

Most of Kakadu floodplain <0.5m asl

### **Snow cover & duration declining**




### Kelp forests declining

### Shark Bay seagrass

### Jarrah forest dieback due to heat and drought



### Wildlife













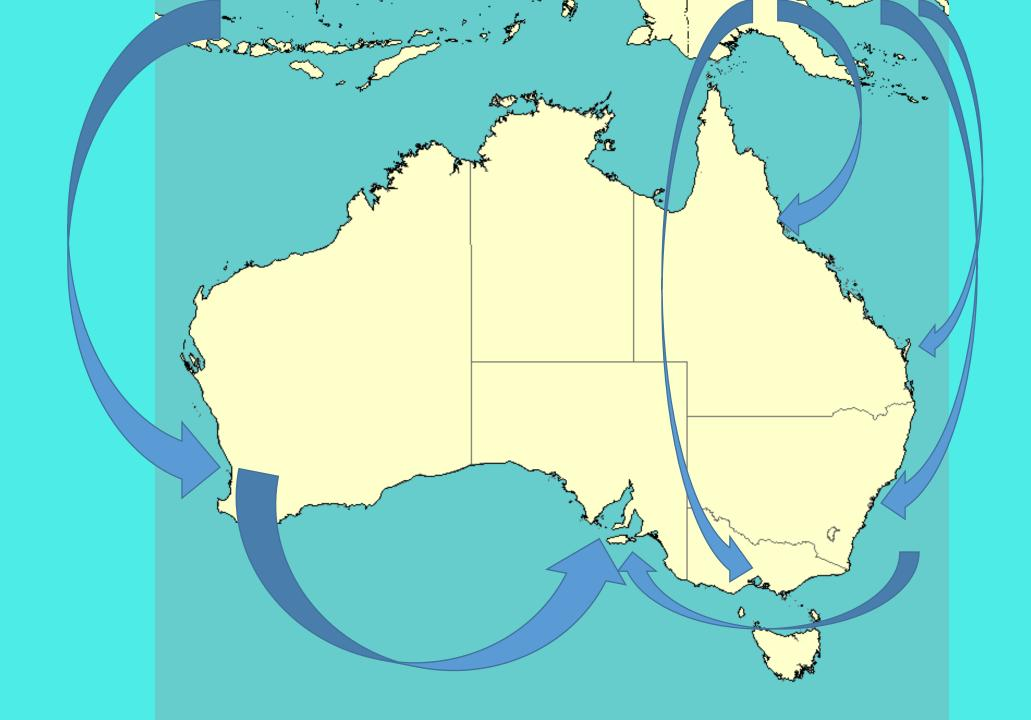
### Turtles feminizing



## We are losing species

Province and a the All province







*"The attractiveness of certain tourism destinations may change depending on the extent and nature of climate change in that area"* (Climate Change Guide for Australian tourism operators 2009)



Tourism 2020 plan: notes that tourism businesses need to *"engage in climate change adaptation through the CSIRO Climate Change Adaptation project"* 



#### ICONS AT RISK: CLIMATE CHANGE THREATENING AUSTRALIAN TOURISM



#### www.climatecouncil.org.au/

CLIMATECOUNCIL ORG. AU



#### COMPOUND COSTS: HOW CLIMATE CHANGE IS DAMAGING AUSTRALIA'S ECONOMY





#### THIS IS WHAT CLIMATE CHANGE LOOKS LIKE

https://www.climatecouncil.org.a u/resources/ecosystems-report/

#### **Break** *Mute your microphone*



### Discussion: implications for the Australian Climate Roundtable



#### **Discussion questions (1)**

- Initial Roundtable reactions to presentations
- Participants with respect to your sectors/orgs:
  - Are there risks/impacts we haven't discussed yet?
  - How do the impacts discussed play out for you/constituents?
  - What areas would you like to know more about?
- Some important impacts can't be meaningfully translated to \$. How best to describe?



aigroup.com.au

#### **Discussion questions (2)**

- What do water/land/ag impacts mean for mitigation opportunities?
  - Eg bioenergy, biosequestration, livestock feed shift, plant based meats
- Thinking about resilience to water/land/ag impacts:
  - How do these affect resilience to other events (drought, ag market trends, greenfields development)
  - What do measures to increase resilience look like?



aigroup.com.au

#### Close



#### Close

- Next workshop set for Monday 27 April 9am-12pm
  - Again by video
  - Topic is Sectoral Impacts: Health, Communities and Infrastructure
- Welcome feedback on the format and process to:
  - <u>Tennant.reed@aigroup.com.au</u>
  - <u>Rachael.Wilkinson@aigroup.com.au</u>



aigroup.com.au